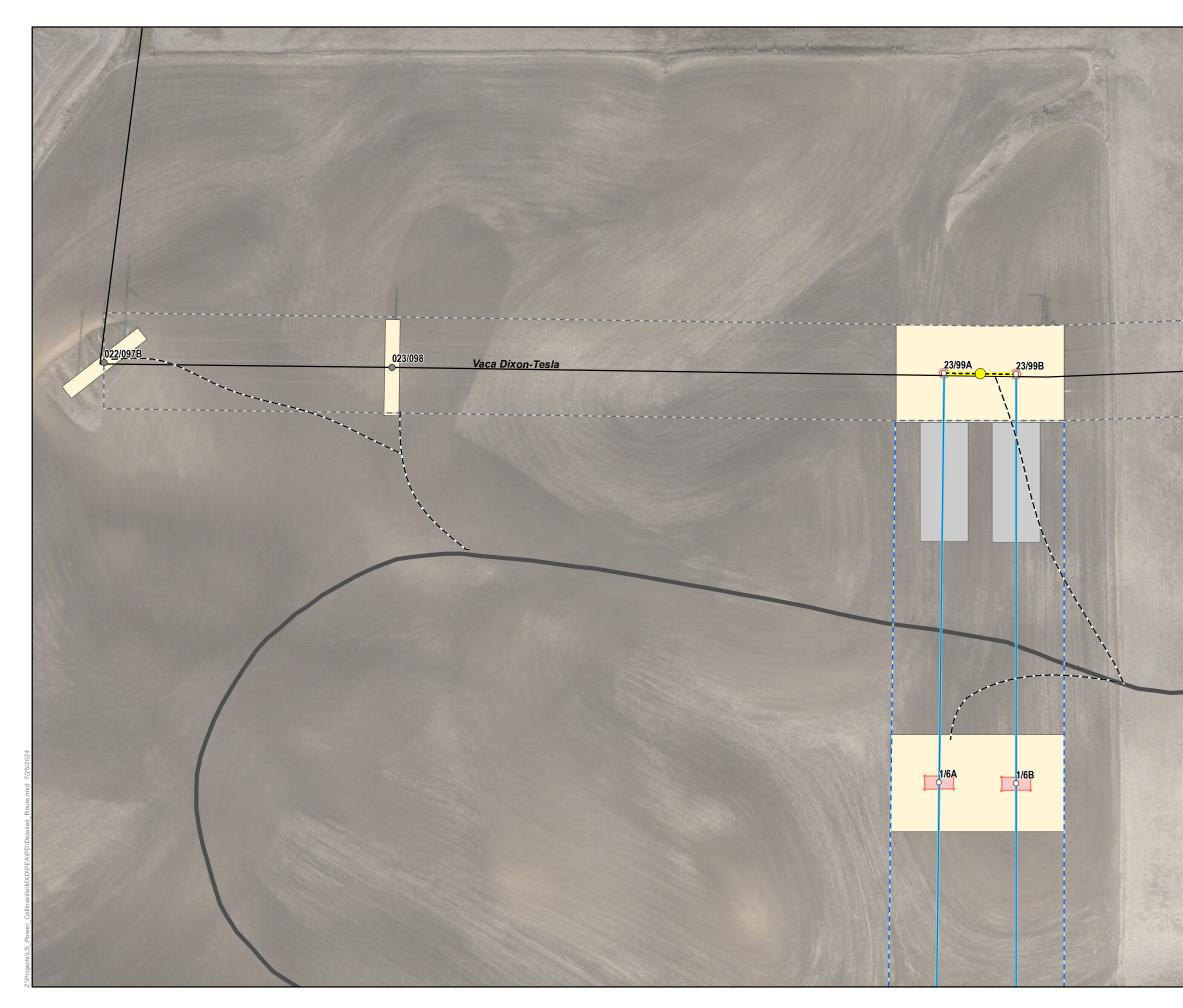

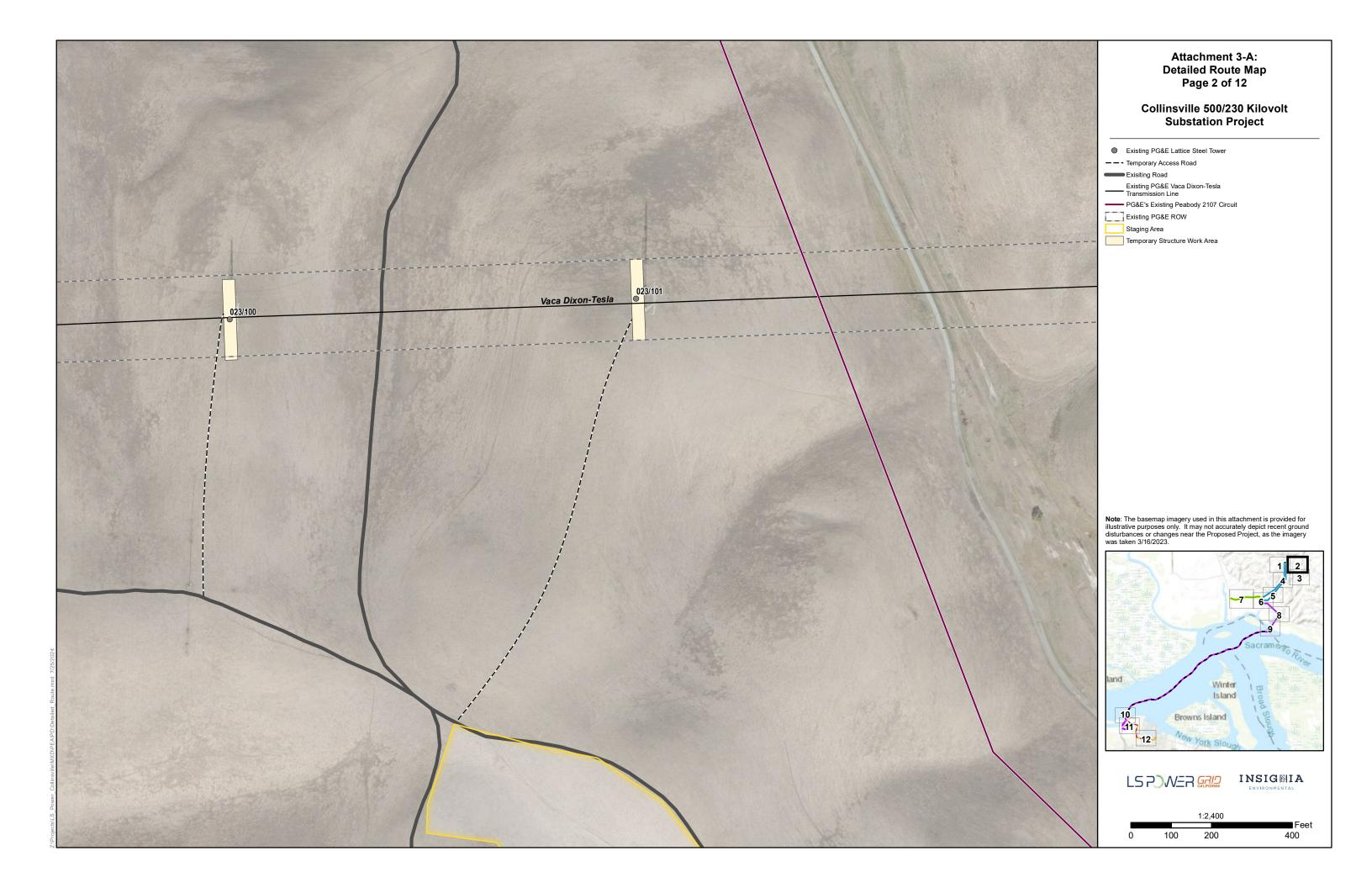
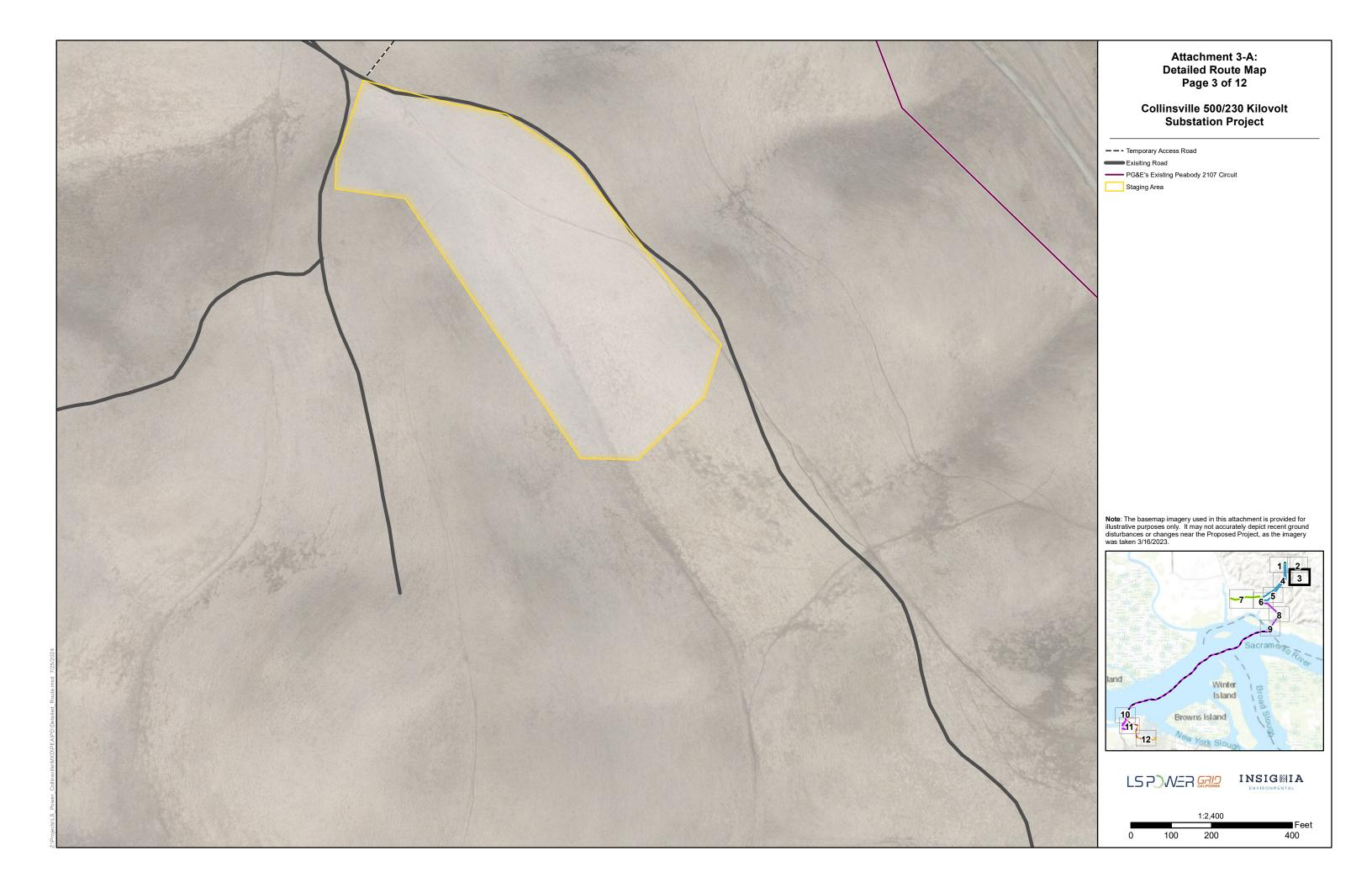
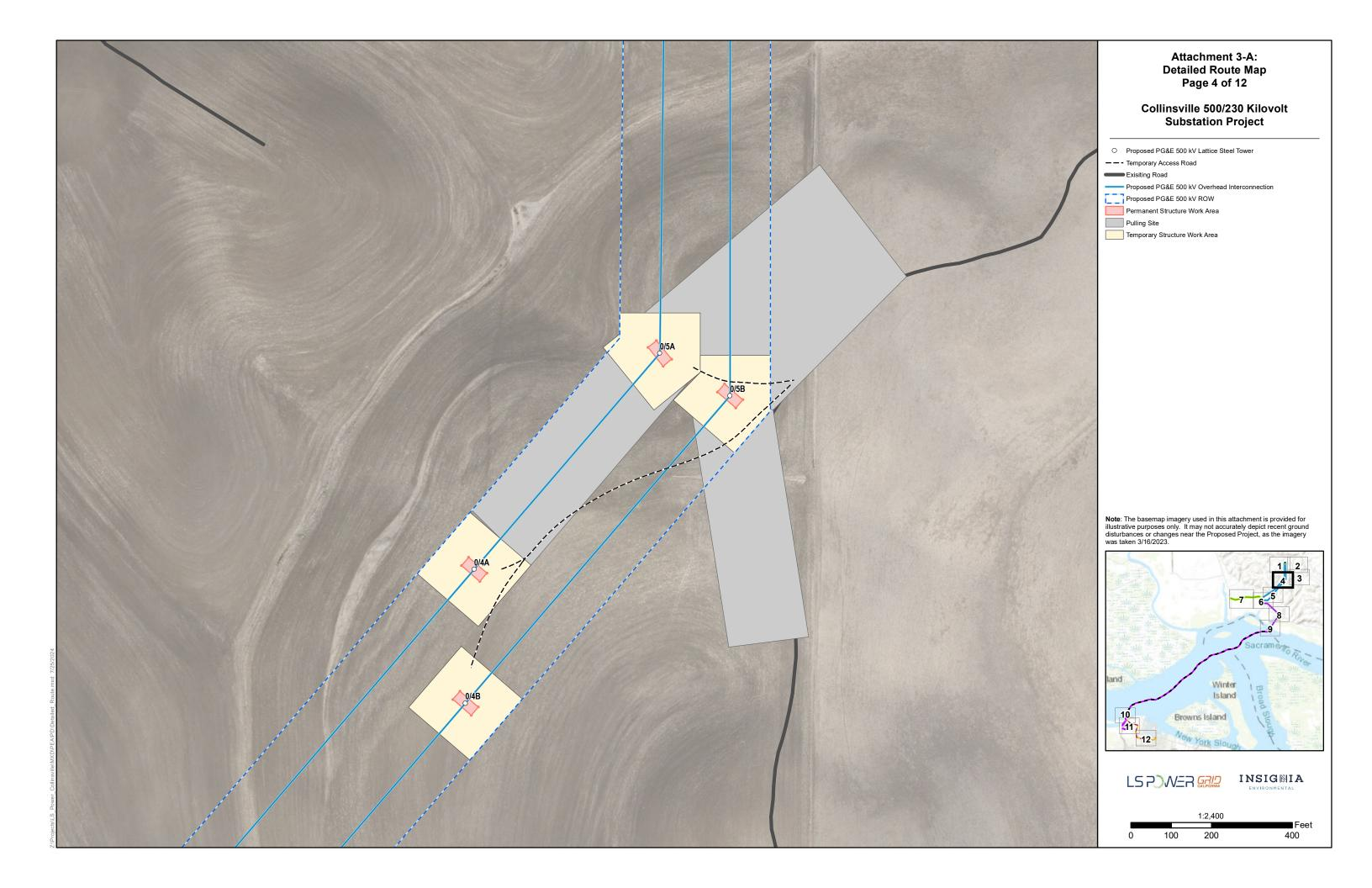
ATTACHMENT 3-A: DETAILED ROUTE MAP









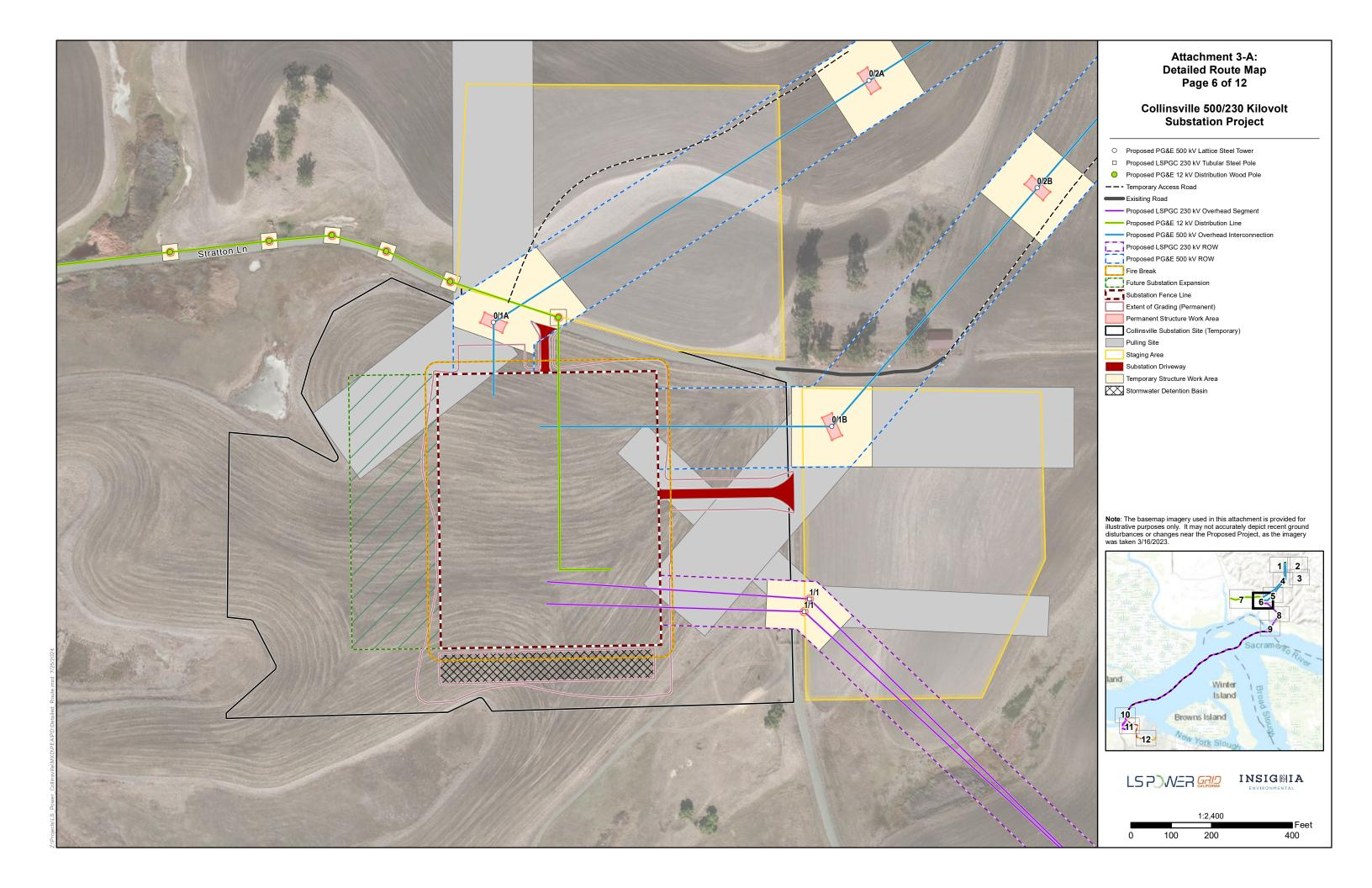




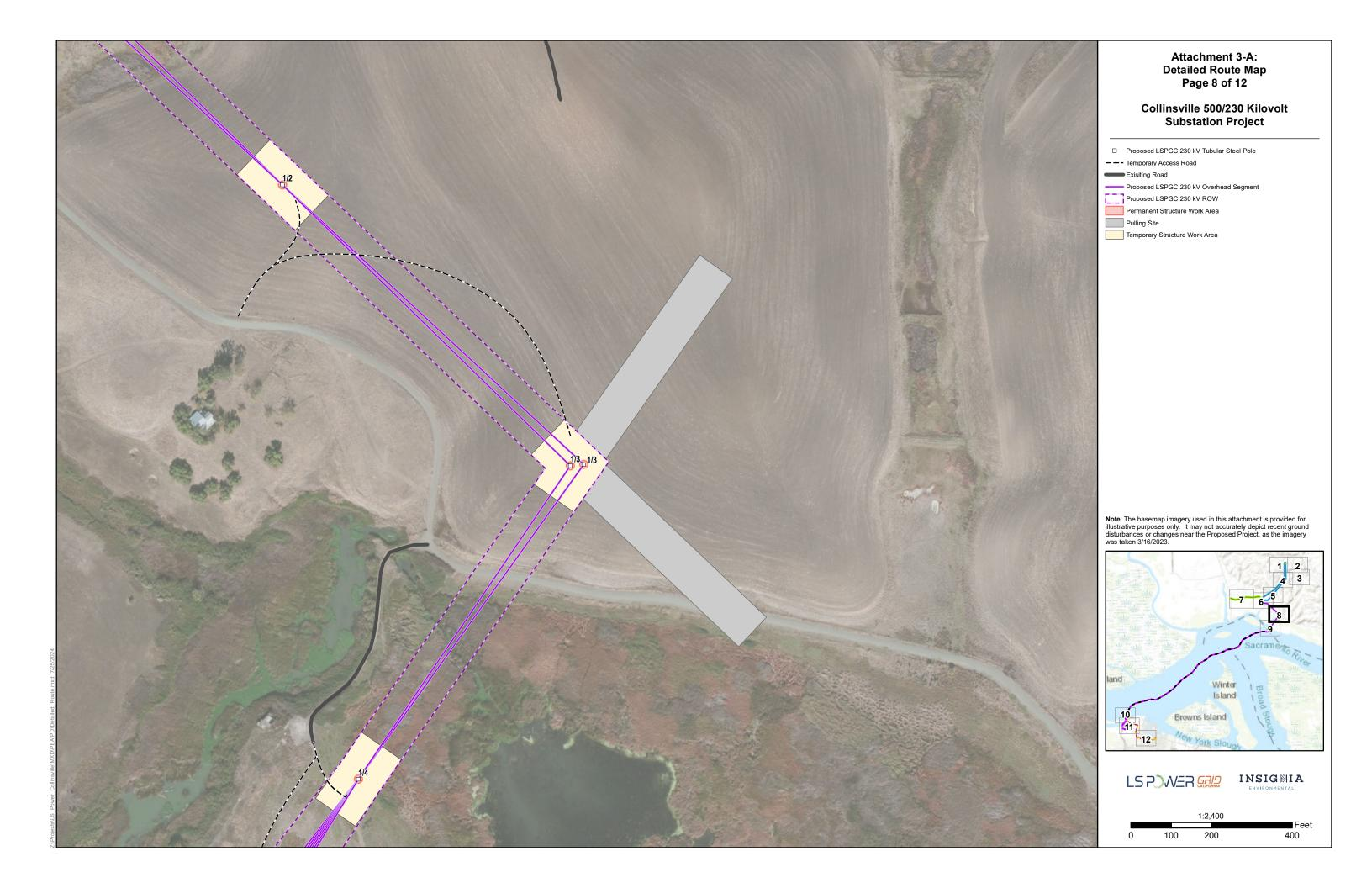
Attachment 3-A: Detailed Route Map Page 5 of 12

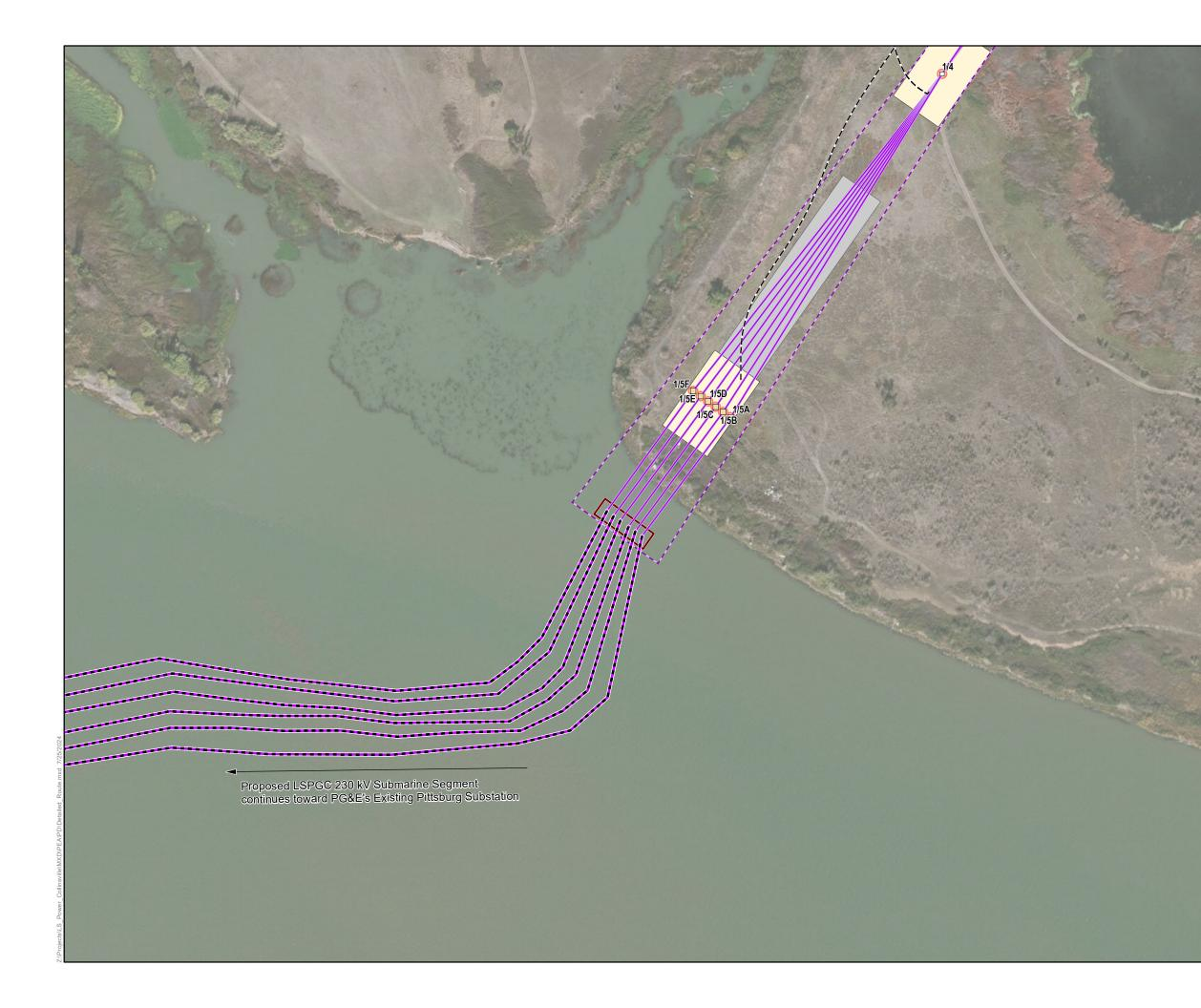
Collinsville 500/230 Kilovolt Substation Project

O Proposed PG&E 500 kV Lattice Steel Tower ---- Temporary Access Road Exisiting Road ----- Proposed PG&E 500 kV Overhead Interconnection Proposed PG&E 500 kV Overhea Proposed PG&E 500 kV ROW Fire Break Substation Fence Line Extent of Grading (Permanent) Permanent Structure Work Area Collinsville Substation Site (Temporary)
Pulling Site Staging Area Substation Driveway Temporary Structure Work Area Note: The basemap imagery used in this attachment is provided for illustrative purposes only. It may not accurately depict recent ground disturbances or changes near the Proposed Project, as the imagery was taken 3/16/2023. 1 2 3 5 acrame land Winter Island 10 Browns Island \$117 -12-Ow York SI INSIGNIA LS P NER GRID ENVIRONMENTAL 1:2,400 Feet 200 0 100 400









Attachment 3-A: Detailed Route Map Page 9 of 12

Collinsville 500/230 Kilovolt Substation Project

